# Optimize Performance with Analysis and Visualization

Evaluate more what-if scenarios earlier in the design process to help get higher-quality designs faster.

### **Stormwater Analysis and Simulation**

Design and analyze stormwater systems with integrated simulation tools for collection systems, ponds, and culverts. Help reduce post-development runoff, and prepare reports to support LEED stormwater quantity and quality requirements.

Evaluate more design alternatives, including innovative green best management practices to create a more environmentally sensitive and visually appealing design. Prepare accurate construction documents, including hydraulic and energy grade lines, to assist in validating design and ensuring public safety.

AutoCAD Civil 3D includes three integrated extensions for stormwater hydraulics and hydrology:

**Hydraflow Storm Sewers Extension**—a full-featured, easy-to-use storm sewer design and analysis package.

# Hydraflow Hydrographs Extension—a

comprehensive solution for watershed analysis and detention pond designs.

**Hydraflow Express Extension**—a collection of powerful calculators to help solve everyday hydraulics and hydrology challenges.

### **Geospatial Analysis and Mapping**

AutoCAD Civil 3D includes geospatial analysis and mapping capabilities to support engineering-based workflows. Analyze spatial relationships between drawing objects. Extract or create new information by overlaying two or more topologies. Create and use buffers to select features within the specified buffer distance of other features. Create detailed maps using publicly available geospatial information to assist with site selection and better understand design constraints at the proposal stage of a project. Create robust mapping exhibits to assist with due diligence, help develop better stormwater strategies, and meet LEED requirements for sustainable design.

### Sustainable Design

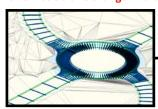
AutoCAD Civil 3D software helps make every project more sustainable. When the engineer has a robust model of the site conditions and design constraints and the power to evaluate alternatives, more innovative and environmentally sensitive designs can be considered. AutoCAD Civil 3D includes tools to assist with many aspects of recognized sustainability initiatives, such as LEED®, by providing analysis to study linkage, project orientation, stormwater management alternatives, and more.

### Visualization

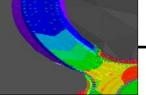
Create powerful visualizations that give stakeholders an opportunity to experience the project before it is real. Produce visualizations directly from the model for several design alternatives to better understand the impact of the design on the community and the surrounding environment. Make photorealistic renderings of your models using Autodesk® 3ds Max® software. Publish the model to Google Earth for even greater understanding of the project in true context.



### One model. One change. Multiple updates. All automatic.




**Model.** Use the intelligent and dynamic tools to quickly make a design change at any stage of the project.



Analysis. Make better-informed decisions and choose design alternatives based on analytical and performance results.



**Visualization.** Quickly and efficiently produce visualizations that remain in sync with design changes as they are made.



**Documentation.** The model automatically reflects any changes to drafting and annotation throughout the project.

With AutoCAD Civil 3D, we can spend more time on design and less time worrying about drafting—improving the overall quality of the service we provide to our clients.

Mike MatsumotoPresident and CEOSSFM International

### Learn More or Purchase

Access specialists worldwide who can provide product expertise, a deep understanding of your industry, and value that extends beyond your software purchase. To purchase AutoCAD Civil 3D software, contact an Autodesk Premier Solutions Provider or Autodesk Authorized Reseller. Locate a reseller near you at www.autodesk.com/reseller.

### **Autodesk Learning and Education**

From instructor-led or self-paced classes to online training or education resources, Autodesk offers learning solutions to fit your needs. Get expert guidance at an Autodesk Authorized Training Center (ATC®) site, access learning tools online or at your local bookstore, and validate your experience with Autodesk certifications. Learn more at www.autodesk.com/learning.

### **Autodesk Services and Support**

Accelerate return on investment and optimize productivity with innovative purchase methods, companion products, consulting services, and support from Autodesk and Autodesk authorized partners. Designed to get you up to speed and keep you ahead of the competition, these tools help you make the most of your software purchase-no matter what industry you are in. Learn more at www.autodesk.com/servicesandsupport.

### Autodesk Subscription


Get the benefits of increased productivity, predictable budgeting, and simplified license management with Autodesk® Subscription. You get any new upgrades of your Autodesk software and any incremental product enhancements, if these are released during your Subscription term. In addition, you get exclusive license terms available only to Subscription members. A range of community resources, including web support direct from Autodesk technical experts, self-paced training, and e-Learning, help extend your skills and make Autodesk Subscription the best way to optimize your investment. Learn more at www.autodesk.com/subscription.

Autodesk is committed to sustainability. This brochure is printed on 25 percent postconsumer waste recycled p

Autodesk, AutoCAD, ATC, Civil 3D, Revit, DWF, and 3ds Max are registered trademarks or trademarks of Autodesk, Inc., and/or its subsidiaries and/or affiliates in the USA and/or other countries. All other brand names, product names, or trademarks belong to their respective holders. Autodesk reserves the right to alter product offerings and specifications at any time without notice, and is not responsible for typographical or graphical errors that may appear in this document.

© 2009 Autodesk. Inc. All rights reserved. BROA1-00000-MZ52

Do More. Change the world in 3D.




**AutoCAD**°

Autodesk<sup>®</sup>

A Powerful Building Information Modeling Solution for Civil Engineering

AutoCAD Civil 3D software supports an integrated process focused on a coordinated digital model from design, analysis and documentation to construction.



### **AutoCAD Civil 3D for Transportation**

The AutoCAD Civil 3D model can be used by transportation professionals to help streamline processes in all stages of a roadway design project. In conceptual design, analysis tools can be used to more quickly identify problems and probable impacts for various scenarios. In final design, project data, including horizontal and vertical geometries, drainage features, utilities, and right-of-way, are connected to each other and to the documentation, allowing for last-minute design changes to be more quickly synchronized with highway plans production. Powerful visualizations and simulations can help predict what the road will look like and how it will perform. The final design model can be directly consumed during construction, making the process of delivering 3D models to contractors for automated machine guidance.

### **AutoCAD Civil 3D for Land Development**

AutoCAD Civil 3D software provides tools that the land development professional can use to provide their clients with more profitable and sustainable alternatives. Conceptual design tools allow the engineer to work through several design options with intelligent data that previously would have been compiled from maps, taking days instead of minutes. Land planning work that previously was done strictly in 2D can now be done more effectively in less time while truly understanding the site through 3D analysis. The engineer can balance the scope of the development with environmental constraints regarding stormwater management issues, aesthetic concerns, and construction costs. Once the final design is chosen, the construction documents are easily created from the BIM model.

### **AutoCAD Civil 3D for Environmental**

Environmental engineers can use the power of BIM in all stages of their projects. Large areas can be more effectively mapped and studied by importing and analyzing geographic information system (GIS) data. Topography can be imported from a variety of sources to build surface terrain models for watershed analysis and more. Environmental design projects can utilize grading and corridor modeling tools to create channels, streams, ponds, embankments, and dams. The model can then be dynamically labeled for construction documents. Realistic visualizations help communicate the intent of the project to clients, government agencies, and the public.

# Benefit from Tools Purpose-Built for Surveying and Design

Help streamline project workflows by automating time-consuming modeling and design tasks.

Pull in aerial imagery and terrain models from the Google Earth™ application; import geographic information system data such as road centerlines and wetlands boundaries; and then use the purposebuilt design tools to lay out preliminary road and lot designs—all without hiring a survey crew.

Survey functionality is fully integrated, so you have a more consistent environment for all tasks, including direct import of raw survey data, leastsquares adjustment, editing of survey observations, and automated creation of survey figures and surfaces. Most important, the result—points, survey figures, and surfaces—can be used throughout the design process.

Build surfaces from traditional survey data, such as points and breaklines. Utilize large data sets from aerial photogrammetry, and digital elevation models by taking advantage of the surface reduction tools. View the surface as contours or triangles, or create powerful elevation and slope banding analysis. Study water flow over the surface and build watershed catchment maps. Use surfaces as a reference for creating profiles, sections, grading plans, and corridors, maintaining dynamic relationships to source data.

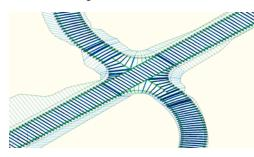
## Grading

Team members can use the powerful daylighting and grade projection tools to generate surface models for any type of grading projection. You also get easy-to-use graphical and tabular grading manipulation tools for use in the development of surfaces or surfaces.

Generate parcels by converting existing AutoCAD® entities or by using flexible layout tools to automate the process. The software uses a topology to manage parcels so that a change to one parcel is automatically reflected in neighboring parcels. Advanced layout tools include options for measuring frontage at an offset and laying out parcels by minimum depth and width.

### **Corridor Modeling**

Corridor modeling combines horizontal and vertical geometric constraints with customizable cross sectional components called subassemblies to create a dynamic model of roads and other transportation systems. Use the included subassemblies—ranging from travel lanes, sidewalks, and ditches to complex lane components—or create your own to match any conceivable design standard.



### Automated Intersection Modeling

Build interactive intersection models that dynamically update, so you can focus on optimizing the design and know the production drawings and annotations will always stay up to date.

### **Criteria-Based Geometric Design**

Quickly lay out plan and profile alignment geometry with design criteria based on AASHTO standards or standards customized for clients' needs. Design constraints alert users when standards violations occur, providing immediate feedback so necessary modifications can be made.

Use rules-based tools to lay out sanitary and storm drainage systems. Make changes to pipes and structures using graphical or numerical input, and conduct interference checks. Plot and complete final drafting of the pipe network in plan, profile, and section views, and share pipe network information, such as material and size, with external analysis applications

### **Earthwork Calculations**

More quickly process earth volumes between your existing and proposed surfaces using composite volume or average end area methods. Use the Autodesk civil engineering solution to generate mass haul diagrams for analyzing the distance over which cut and fill can balance, the amount of material to be moved, the direction of movement, and the identification of borrow pits and dump sites.

### **Quantity Takeoff Analysis**

Extract material quantities from corridor models, or assign material types to lightposts, landscaping, and more. Run reports, or utilize built-in pay item lists to generate bid-ready contract documents. Make better decisions about the cost of the project earlier in the design process with accurate quantity takeoff tools.




### **Production Drafting**

Automatically generate production plans such as fully annotated section sheets, profiles, grading plans, and more. Most important, drafting can be generated across multiple drawings by using xrefs and data shortcuts. The result is a workflow that enables production sheets to use a single instance of the model. And if the model changes, you can more quickly synchronize all production sheets to reflect the update.

with the model.

### **Plan Production**

A comprehensive tool assists with the layout of plan and profile sheets. Fully integrated with the AutoCAD Sheet Set Manager, the Plans Production wizard automates the layout of sheets and matchlines along alignments, and generates plan and profile sheets based on the layout. The finished product is a series of drawing sheets ready for final



The map books functionality lays out sheets across your project while generating key maps and legends for your entire sheet set. This capability is ideal for laying out utility maps, grading plans, or even crosssection sheets.

### **Drafting Styles and Standards**

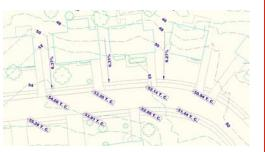
The software provides country-specific CAD styles to control many aspects of drawing display. Colors, linetypes, contour increments, labeling, and much more are fully controlled by styles.

Deliver High-Quality Construction Documentation

Help enhance productivity and deliver more consistent

construction documentation that remains synchronized

The software's annotation is derived directly from design objects or through external references, and updates automatically when the design changes. It also automatically responds to changes in drawing scale and view orientation so if you rotate or change the plot scale within different viewports, the labels update instantly.



AutoCAD Civil 3D software provides flexible, realtime, and extensible report generation directly in the software. And, because the data is derived directly be updated, ges are made.

Quantity Takeoff R	eport
Pay Item ID	Description
31.1000	SOD LAWN
531.1000	SOD LAWN
31.1000	SOD LAWN
31.1000	SOD LAWN
531.1000	SOD LAWN
31.1000	SOD LAWN
531.1000	SOD LAWN
31.1000	SOD LAWN
531.1000	SOD LAWN
531.1000	SOD LAWN
31.1000	SOD LAWN
531.1000	SOD LAWN

## Better Coordination

With AutoCAD Civil 3D, you work from the same consistent, up-to-date model—so your team stays better coordinated throughout the project, from survey to construction

### **Data Shortcuts and References**

With data shortcuts and xrefs, project members can share model data such as surfaces, alignments, and pipes, working off the same instance of a design object fo multiple design tasks. Annotation can also be generated from the data shortcuts or directly through an xref to help ensure that production drafting remains in sync.

### Advanced Data Management

For companies looking for advanced data management, the addition of Autodesk® Vault technology enhances data shortcut functionality with advanced change management, version control, user permissions, and archive control.

### **Design Review**

Today, the engineering process is more complex than ever. Design review often involves team members who are not CAD oftware users yet are vital to the project. Publishing to DWF™ file format allows you to digitally extend design review to your team.

### **Multidiscipline Coordination**

The ability to import Autodesk® Revit® Architecture software building shells into AutoCAD Civil 3D enables civil engineers to use information such as utility connection points, roof areas, building entrances directly from the architects. Similarly, transportation design engineers can pass information such as profiles, alignments, and surfaces directly to the structural engineers, to assist in the layout of bridges. box culverts, and other transportation structures in Autodesk® Revit® Structure 2010 software.